

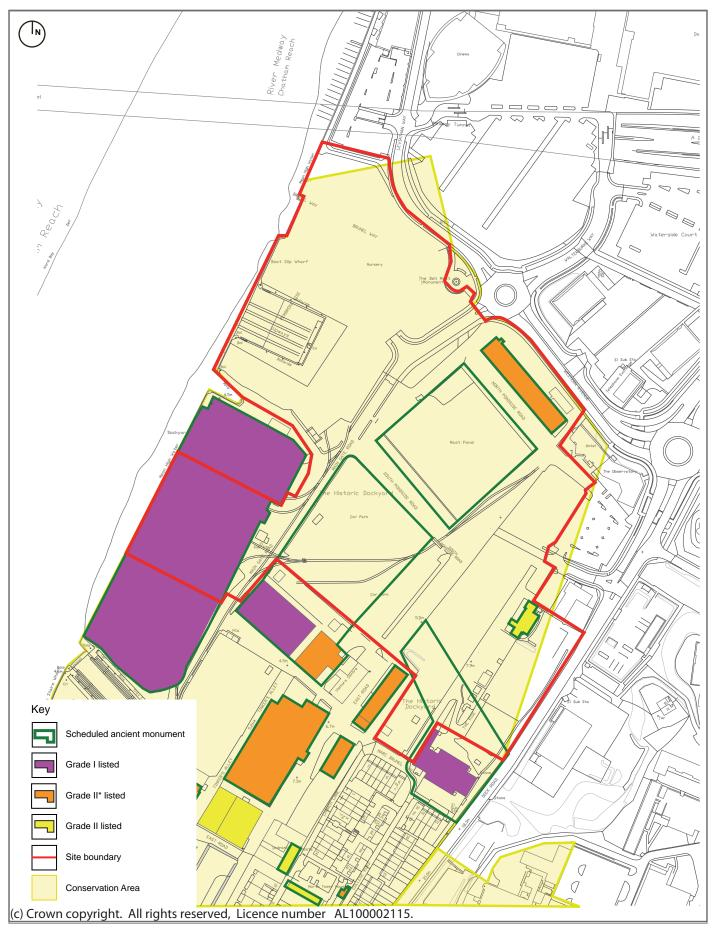
Project: Chatham Interface Land

Title: Figure 1 - Study Area Location Plan

Reference: SEEL2001
Date: July 2010
Scale: NTS

TURLEYASSOCIATES

25 Savile Row London W1S 2ES



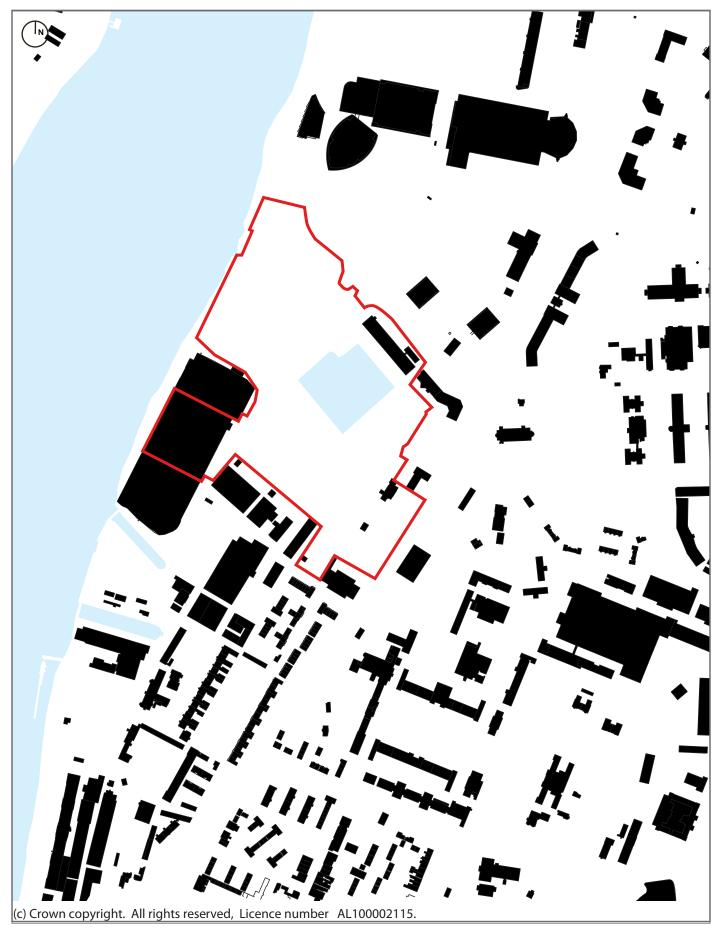
Project: Chatham Interface Land

Title: Figure 2 - Heritage Designations

Reference: SEEL2001
Date: July 2010
Scale: NTS

TURLEYASSOCIATES

25 Savile Row London W1S 2ES

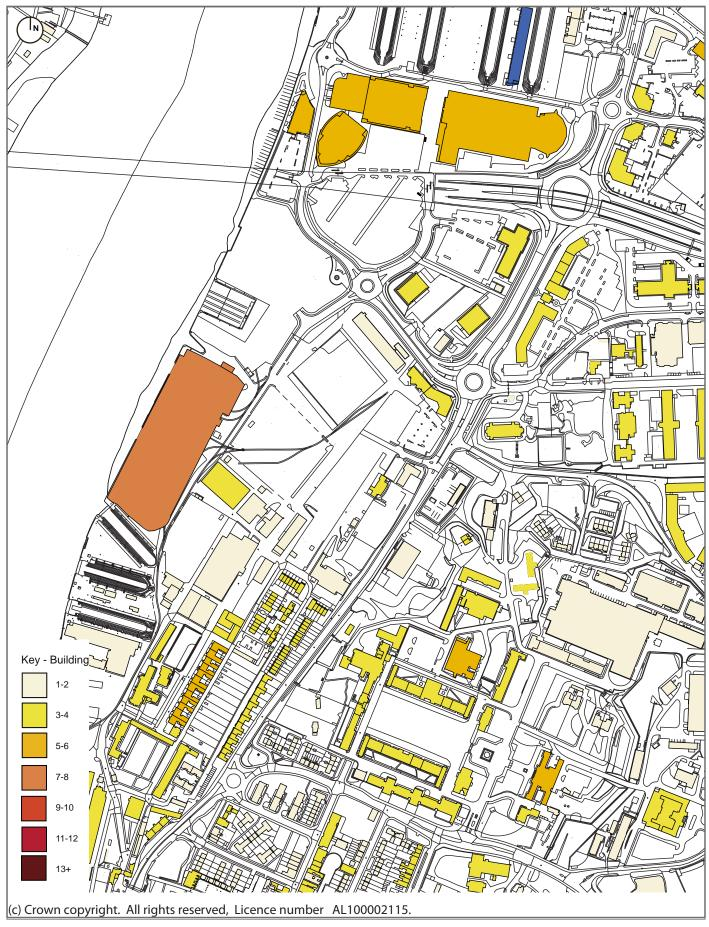


Project: Chatham Interface Land **Title:** Figure 3 - Figure Ground

Reference: SEEL2001
Date: July 2010
Scale: NTS

TURLEYASSOCIATES

25 Savile Row London W1S 2ES

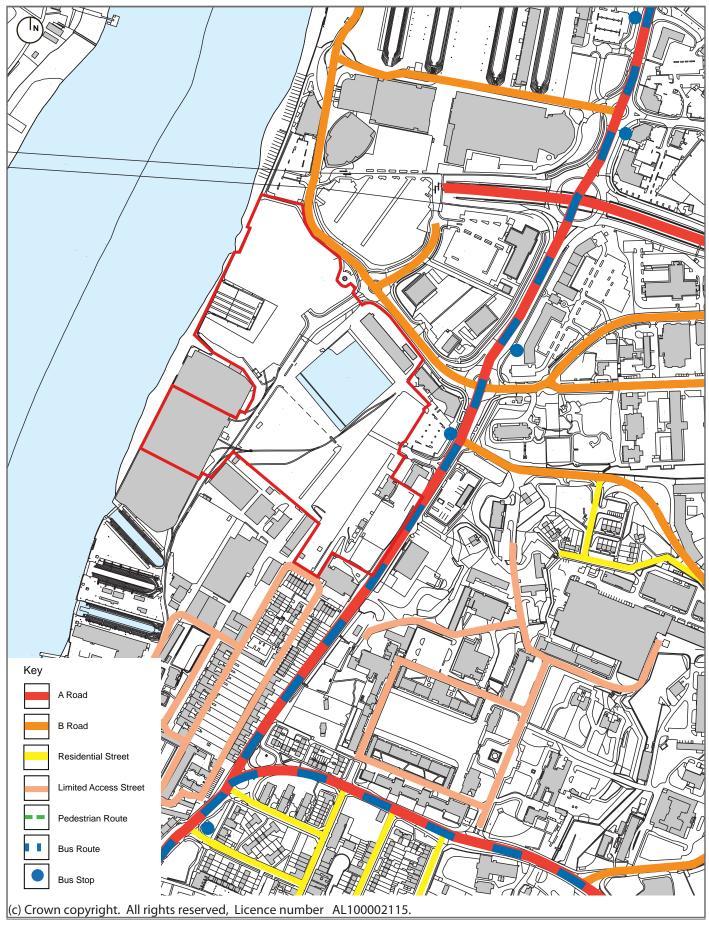


Project: Chatham Interface Land **Title:** Figure 4 - Building Heights

Reference: SEEL2001
Date: July 2010
Scale: NTS

TURLEYASSOCIATES

25 Savile Row London W1S 2ES



Project: Chatham Interface Land

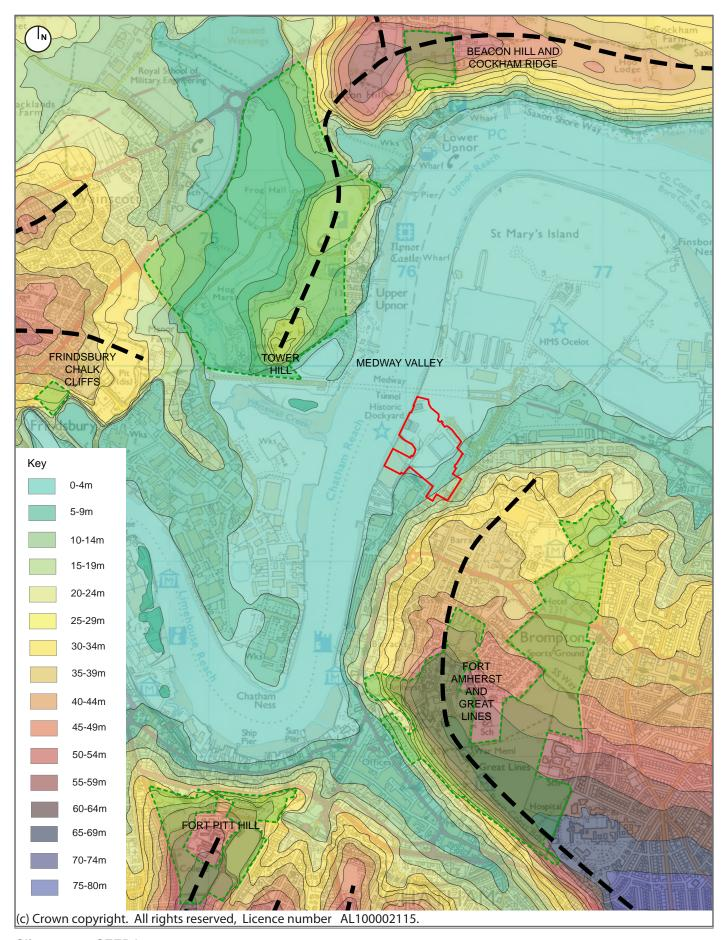
Title: Figure 5 - Local Movement Network

Reference: SEEL2001
Date: July 2010
Scale: NTS

TURLEYASSOCIATES

25 Savile Row London W1S 2ES T: 020 7851 4010

F: 020 7851 4010



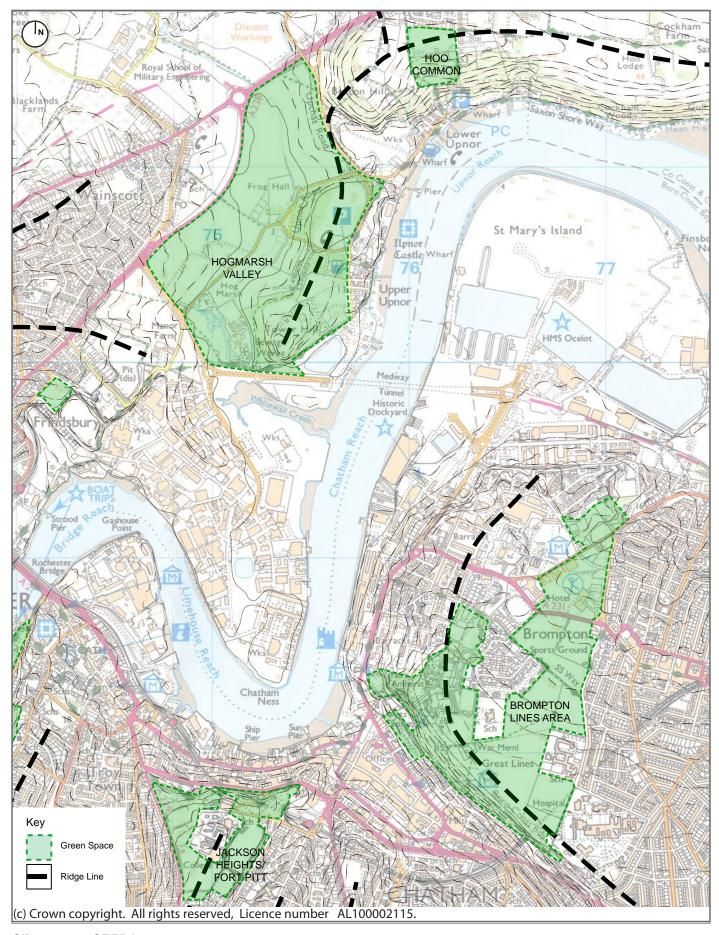
Project: Chatham Interface Land

Title: Figure 6 - Topographical Form

Reference: SEEL2001
Date: July 2010
Scale: NTS

TURLEYASSOCIATES

25 Savile Row London W1S 2ES

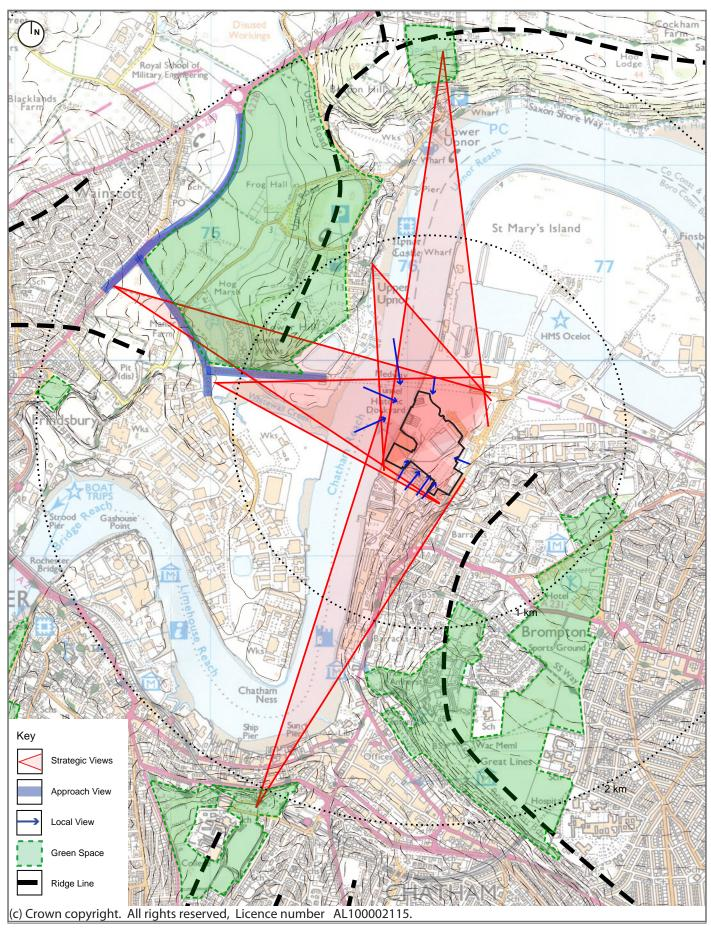


Project: Chatham Interface Land **Title:** Figure 7 - Green Space Areas

Reference: SEEL2001
Date: July 2010
Scale: NTS

TURLEYASSOCIATES

25 Savile Row London W1S 2ES T: 020 7851 4010



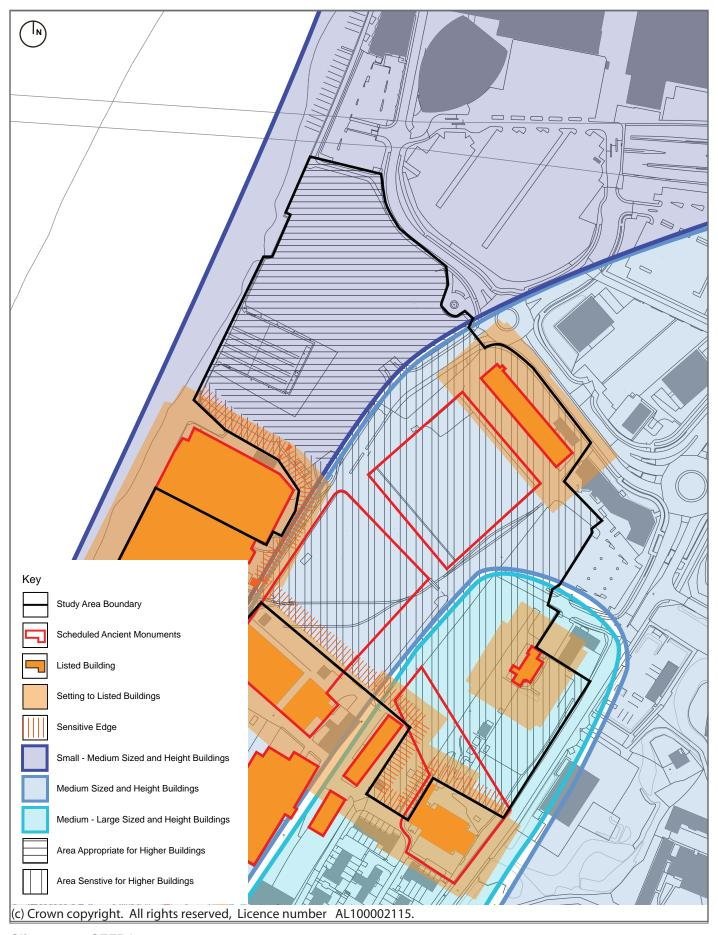
Project: Chatham Interface Land

Title: Figure 8 - Views
Reference: SEEL2001
Date: July 2010

Scale: NTS

TURLEYASSOCIATES

25 Savile Row London W1S 2ES



Project: Chatham Interface Land **Title:** Figure 9 - Results of Stage 1


Reference: SEEL2001
Date: July 2010
Scale: NTS

TURLEYASSOCIATES

25 Savile Row London W1S 2ES



Viewpoint 4 - As taken from the Building Height Policy for Medway SPD



Viewpoint 4 - As taken during the balloon exercise

Project: Chatham Interface Land
Title: Figure 10 - Viewpoint 4

Reference: SEEL2001
Date: July 2010
Scale: NTS

TURLEYASSOCIATES

25 Savile Row London W1S 2ES



Viewpoint 12 - As taken from the Building Height Policy for Medway SPD




Viewpoint 12 - As taken during the balloon exercise

Project: Chatham Interface Land **Title:** Figure 11 - Viewpoint 12


Reference: SEEL2001
Date: July 2010
Scale: NTS

TURLEYASSOCIATES

25 Savile Row London W1S 2ES



Viewpoint 13 - As taken from the Building Height Policy for Medway SPD



Viewpoint 13 - As taken during the balloon exercise

Project: Chatham Interface Land **Title:** Figure 12 - Viewpoint 13

Reference: SEEL2001
Date: July 2010
Scale: NTS

TURLEYASSOCIATES

25 Savile Row London W1S 2ES



Viewpoint B - As taken from the Building Height Policy for Medway SPD



Viewpoint B - As taken during the balloon exercise

Project: Chatham Interface Land **Title:** Figure 13 - Viewpoint B

Reference: SEEL2001
Date: July 2010
Scale: NTS


TURLEYASSOCIATES

25 Savile Row London W1S 2ES

The Study Area



Viewpoint B2 - As taken from the Building Height Policy for Medway SPD



Viewpoint B2 - As taken during the balloon exercise

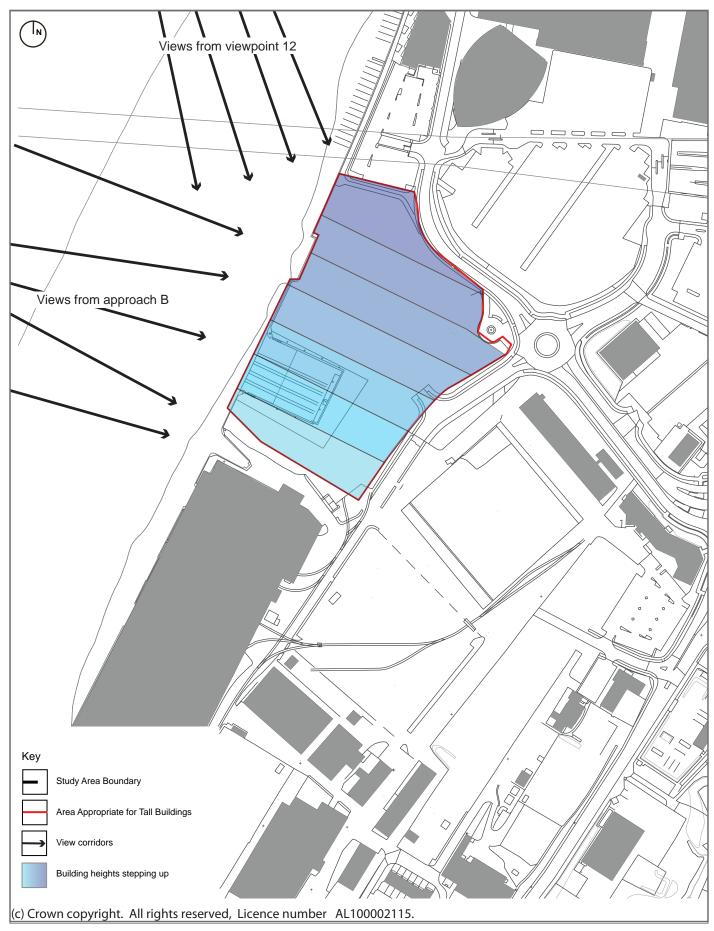
Client: SEEDA

Project: Chatham Interface Land **Title:** Figure 14 - Viewpoint B2

Reference: SEEL2001
Date: July 2010
Scale: NTS

TURLEYASSOCIATES

25 Savile Row London W1S 2ES



Project: Chatham Interface Land **Title:** Figure 15 - Results of Stage 2

Reference: SEEL2001

Date: July 2010

Scale: NTS

TURLEYASSOCIATES

25 Savile Row London W1S 2ES T: 020 7851 4010